


DOCUMENT TYPE: SELF BRIEFING VOR A(CIRCLING) RWY 33 AND RNP A(CIRCLING) RWY33

DOCUMENT ID: SB_RWY 33

AIRPORT G.B. PASTINE ROMA CIAMPINO LIRA-CIA







Pilots Visual Recognition and Familiarization

Rev. 1.2

30/09/2021

INDICE

1.	INTRODUCTION	3
2.	APPROACH PROCEDURES	4
3.	AIRPORT LOCALIZATION	8
4.	VISUAL RECOGNITION - PRESCRIBED TRACKS VOR A CIRCLING RWY33.	. 10



Pilots Visual Recognition and Familiarization

Rev. 1.3

27/01/2022

1. Introduction

Procedures "VOR A (CIRCLING) RWY 33" and "RNP A (CIRCLING) RWY 33" "needs familiarization training because both end with visual prescribed tracks.

Aircraft are allowed to land RWY 33 performing the following APP procedures:

- 1) Procedure VOR/RNP A RWY 33 provided that PAPI, SALS 270m and obstacle lights are compulsory
- 2) Instrument procedure RWY15 circling RWY33 provided that PAPI, SALS 270m are available and the following conditions:
- **1-** pilots not familiar with the aerodrome:

HR SR-30 - SS+30 are allowed to land RWY 33 with ceiling not less than 1500 FT and ground visibility not less than 5 KM.

HR SS+30 - SR-30 not allowed to land RWY 33.

2- pilots who obtained aerodrome familiarization:

VOR A (CIRCLING) RWY 33

HR SR-30 - SS+30 with the following minima

OCA 1350ft, ground visibility 1800m

HR SS+30 - SR-30 are allowed to land RWY 33 with ceiling not less than 1500 FT and ground visibility not less than 3 KM

RNP A (CIRCLING) RWY 33

HR SR-30 - SS+30 with the following minima

OCA 1470ft, ground visibility 2000m

HR ss+30 - SR-30 are allowed to land RWY 33 with ceiling not less than 1500 FT and ground visibility not less than 3 KM

REMARKS

Aerodrome familiarization can be achieved in any flight by PIC (pilot in command) under the supervision of the T.R.E. (Type Rating Examiner) or by round session with self-briefing provided by Airport Operator

DA (local Civil Aviation Authority) can request relevant statement issued by company head of training or issued by the private pilot himself.

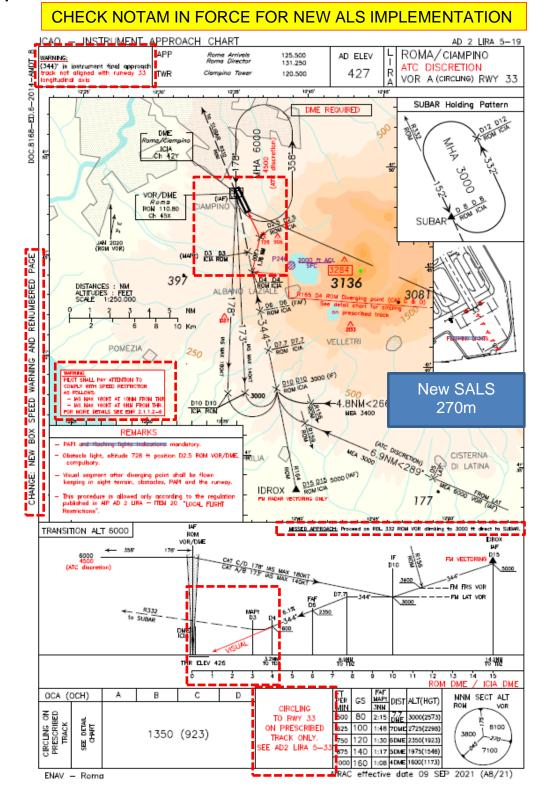


Pilots Visual Recognition and Familiarization

Rev. 1.3

27/01/2022

2. Approach Procedures



MISSED APPROACH: Proceed on RDL 334 ROM VOR climbing to 3000ft direct to SUBAR

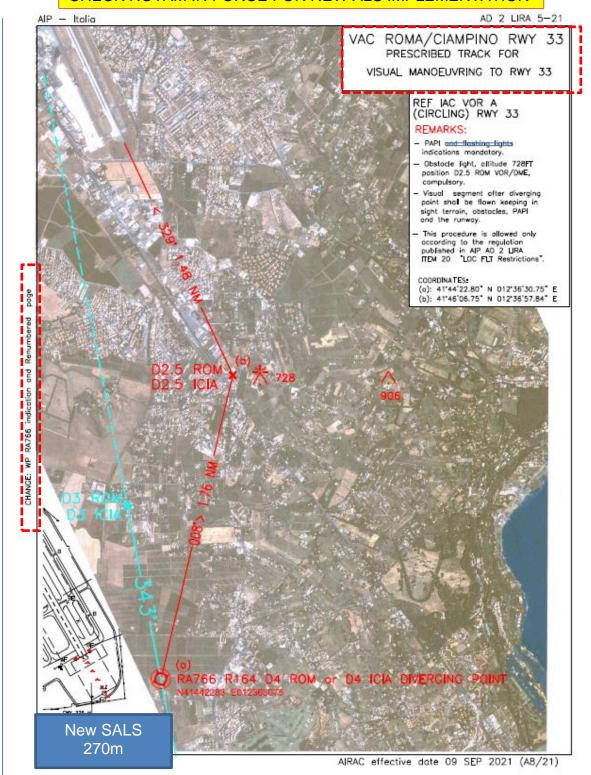


Pilots Visual Recognition and Familiarization

Rev. 1.3

27/01/2022

CHECK NOTAM IN FORCE FOR NEW ALS IMPLEMENTATION



It is mandatory to follow the prescribed tracks on the visual manoeuvring segment

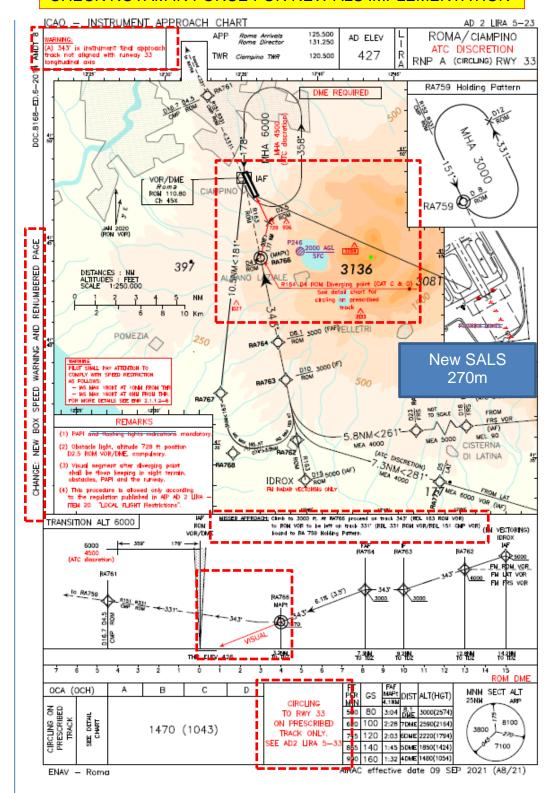


Pilots Visual Recognition and Familiarization

Rev. 1.3

27/01/2022

CHECK NOTAM IN FORCE FOR NEW ALS IMPLEMENTATION



It is mandatory to follow the prescribed tracks on the visual manoeuvring segment

MISSED APPROACH: Climb to 3000 ft. At RA766 proceed on track 343°(RDL 163 ROM VOR) to ROM VOR to be left on track 331° (RDL 331° ROM VOR / RDL 151 CMP VOR) bound to 759 holding pattern



Pilots Visual Recognition and Familiarization

Rev. 1.3

27/01/2022

Roma Ciampino RNP (GNSS) A RWY33 - Instrument Approach Procedure via FRS

Path Terminator	Waypoint identifier	Flyover	Course/Track °M (°T)	Turn Direction	Altitude Constraint (ft)	Speed Limit (kt)/Bank Angle	Recommended Navaid	Bearing/ Range from Navaid	Distance from THR (NM)	Remarks
IF	FRS	-		-	-	-		-	-	-
TF	RA771	-	261 (264.4)	•	+FL90	-	•	-	-	-
TF	RA772	-	261 (264.4)	-	+5000	-	•	-	-	-
TF	RA762	-	261 (264.4)	-	+4000	-	-	-	-	-
TF	RA763	-	343 (346.8)	R	+3000	-	-	-	-	-
TF	RA764	-	343 (346.8)	-	+3000	-	•	-	-	-
TF	RA766	Υ	343 (346.8)	-	-	-	-	-	-	MAPt
TF	ROM	-	343 (346.8)	•	-	-	•	-	-	-
TF	RA761	-	331 (334.3)	-	-	-	•	-	-	-
CF	RA759	-	331 (334.3)	-	3000	-	-	-	-	-

Missed Approach Holding RNAV RA759

Path Terminator	Waypoint Identifier	Inbound Course °M(°T)	Leg Distance (NM) (1)	Timing(min.)/ Waypoint Distance (NM) (2)	Turn Direction	Maximum Altitude (FT)	Maximum Altitude (FL)	Speed Limit (kt)	Magnetio Variation (°)	Navigation Performance
HM	RA759	151 (154)	4.1	1/-	L	3000	•	•	3.0	RNAV 1

Roma Ciampino RNP (GNSS) A RWY33 - Instrument Approach Procedure via ROM

Initial Approach Holding RNAV ROM VOR/DME

Path Terminator	Waypoint Identifier	Inbound Course 9M(°T)	Leg Distance (NM) (1)	Timing(min.)/ Waypoint Dictance (NM) (2)	Turn Direction	Maximum Altitude (FT)	Maximum Altifude (FL)	Speed Limit (kt)	Magnetio Variation (°)	Navigation Performance
HM	ROM	178 (181)	4.3	1/-	L	6000 (*)	-	-	3.0	RNAV 1

(*) 4500 ATC discretion

Path Terminator	Waypoint identifier	Flyover	Course/Track °M (°T)	Turn Direction	Altitude Constraint (ft)	Speed Limit (kt)/Bank Angle	Recommended Navaid	Bearing/ Range from Navaid	Distance from THR (NM)	Remarks
IF	ROM	-	-	-	6000 (*)	-		-	-	-
TF	RA767	-	181 (184.4)	-	-	•	-	-	-	•
TF	RA768	-	163 (166.7)	-	-	185	-	•	-	•
TF	RA762	-	074 (076.7)	L	+4000	185	-	•	-	•
TF	RA763	-	343 (346.8)	L	+3000	•	-	•	-	•
TF	RA764	-	343 (346.8)	-	+3000	-	-	•	-	•
TF	RA766	Υ	343 (346.8)	-	-	-	-	-	-	MAPt
TF	ROM	-	343 (346.8)	-	-	-	-	•	-	•
TF	RA761	-	331 (334.3)	-		-	-	•	-	•
CF	RA759	-	331 (334.3)	-	3000	-	-	•	-	1

(*) 4500 ATC discretion

Missed Approach Holding RNAV RA759

Path Terminator	Waypoint Identifier	Inbound Course °M(°T)	Leg Dictance (NM) (1)	Timing(min.)/ Waypoint Distance (NM) (2)	Turn Direction	Maximum Altitude (FT)	Maximum Altitude (FL)	Speed Limit (kt)	Magnetio Variation (°)	Navigation Performance
HM	RA759	151 (154)	4.1	1/-	L	3000	-		3.0	RNAV 1

ENAV - Roma

AIRAC effective date 09 SEP 2021 (A8/21)



Pilots Visual Recognition and Familiarization

Rev. 1.3 27/01/2022

Waypoint	Latitude	Longitude
RA759	N41552694	E012303942
RA761	N41521926	E012324072
RA762	N41353610	E012391589
RA763	N41383228	E012382093
RA764	N41402212	E012374645
RA766	N41442283	E012363075
RA767	N41374817	E012341158
RA768	N41345292	E012350671
RA771	N41364471	E012533900
RA772	N41361373	E012470122
RA773	N41334520	E012483891

3. Airport Localization



Approaching final RWY 33



Pilots Visual Recognition and Familiarization

Rev. 1.3

27/01/2022



Do not mistake "Appia Nuova" road with the runway. It is very close to the airport, well illuminated during night, but not parallel with runway axis.



Short final RWY 33



Pilots Visual Recognition and Familiarization

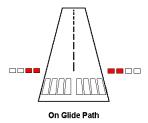
Rev. 1.3

27/01/2022

4. Visual Recognition - Prescribed tracks VOR A (Circling) RWY33 and RNP A (Circling) RWY33



In this position the aircraft will be higher than PAPI path (non standard 3° 30'). As soon as the PAPI is visible follow the correct path






Pilots Visual Recognition and Familiarization

Rev. 1.3

27/01/2022

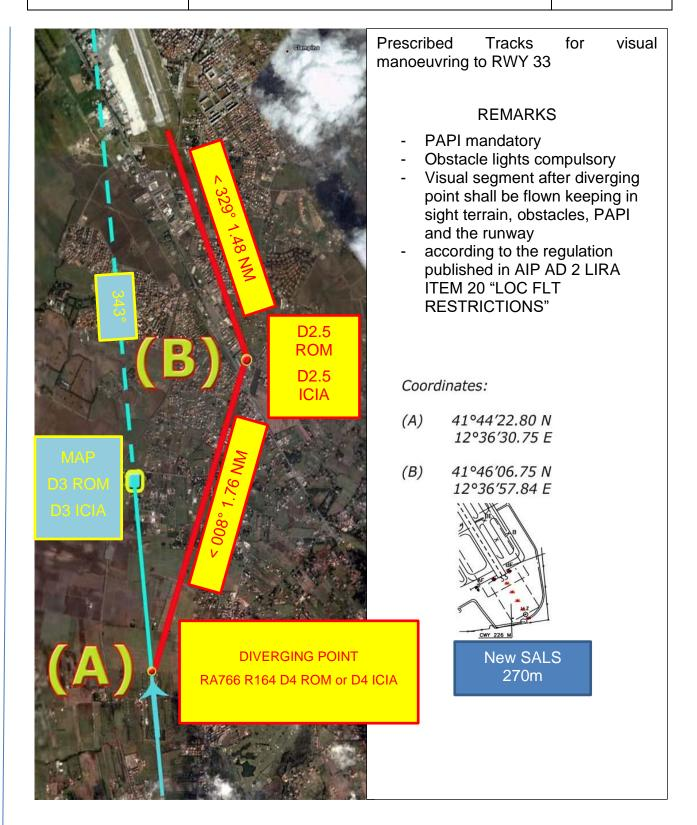




Pilots Visual Recognition and Familiarization

Rev. 1.3

27/01/2022



From the diverging point, 4 DME, it is mandatory to follow the prescribed tracks